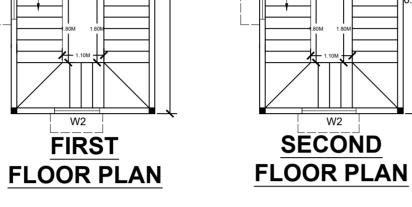


OPEN 2

TERRACE //

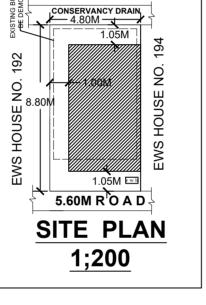
3.27X4.0

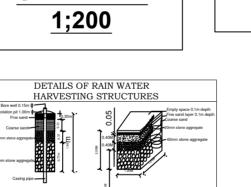


STAIRCASE HEADROOM-PARAPET WALL R.C.C ROOF 0.15M TH B B M WALL 3.00M R.C.C ROOF -3.00M R.C.C ROOF -3.00M

FOUNDATION TO SUIT

SOIL CONDITION





Block :A (ABCD)

Floor Name	Total Built Up	I Built Up Deductions (Area in Sq.mt.)		Proposed FAR Area (Sq.mt.)	Area (Sq.mt.) Total FAR Area	
	Area (Sq.mt.)	StairCase	Void	Resi.	(Sq.mt.)	
Terrace Floor	16.34	16.34	0.00	0.00	0.00	00
Second Floor	22.99	9.57	1.98	11.44	11.44	00
First Floor	26.75	9.57	1.98	15.20	15.20	00
Ground Floor	25.46	11.55	0.00	13.91	13.91	01
Total:	91.54	47.03	3.96	40.55	40.55	01
Total Number of Same Blocks	1					
Total:	91.54	47.03	3.96	40.55	40.55	01

ELEVATION

i toquii ou i	anding(ra	olo raj						
Block	ock		Area	Ur	nits		Car	
Name	Name Type	SubUse	(Sq.mt.)	Reqd.	Prop.	Reqd./Unit	Reqd.	Prop.
A (ABCD)	Residential	Bungalow	50 - 225	1	-	1	1	-
	Total :		-	-	-	-	1	0

SCHEDULE OF JOINERY:

BLOCK NAME	NAME	LENGTH	HEIGHT	NOS
A (ABCD)	D2	0.75	2.10	01
A (ABCD)	D1	0.90	2.10	03
A (ABCD)	MD	0.93	2.10	01

SCHEDULE OF JOINERY:

BLOCK NAME	NAME	LENGTH	HEIGHT	NOS
A (ABCD)	V	1.20	1.20	02
A (ABCD)	W	2.00	1.80	08

UnitBUA Table for Block :A (ABCD)

onition ratio for blook in (1865)							
FLOOR	Name	UnitBUA Type	UnitBUA Area	Carpet Area	No. of Rooms	No. of Tenemen	
GROUND FLOOR PLAN	SPLIT GF1	FLAT	71.24	71.24	2	1	
FIRST FLOOR PLAN	SPLIT GF1	FLAT	0.00	0.00	2	0	
SECOND FLOOR PLAN	SPLIT GF1	FLAT	0.00	0.00	2	0	
Total:	-	-	71.24	71.24	6	1	

IOCK USE/SUBL	JSE Details
Block Name	

SECTION AT 'AA'

Block Name	Block Use	Block SubUse	Block Structure	Block Land Use Category
A (ABCD)	Residential	Bungalow	Bldg upto 11.5 mt. Ht.	R

Required Parking(Table 7a)

	O (,						
Block	Туре	Type SubUse		Ur	nits		Car	
Name	Туре	Subose	(Sq.mt.)	Reqd.	Prop.	Reqd./Unit	Reqd.	Prop.
A (ABCD)	Residential	Bungalow	50 - 225	1	-	1	1	-
	Total :		-	-	-	-	1	0

Parking Check (T	able 7b)				
Vehicle Type	Reqd.		Achieved		
	No.	Area (Sq.mt.)	No.	Area (Sq.mt.)	
Car	1	13.75	0	0.00	
Total Car	1	13.75	0	0.00	
TwoWheeler	-	13.75	0	0.00	
Other Parking	-	-	-	0.00	
Total		27.50	0.00		

FAR & Lene	ment Details	3					
Block	No. of Same Bldg	Total Built Up Area (Sq.mt.)	Deductions (Area in Sq.mt.)		Proposed FAR Area (Sq.mt.)	Total FAR Area (Sq.mt.)	Tnmt (No.)
			StairCase	Void	Resi.		
A (ABCD)	1	91.54	47.03	3.96	40.55	40.55	01
Grand Total:	1	91.54	47.03	3.96	40.55	40.55	1.00

Approval Condition:

This Plan Sanction is issued subject to the following conditions:

1.Sanction is accorded for the Residential Building at SITE NO-193,72ND CROSS KUMARSWAMY LAYOUT 1ST STAGE RCC HOUSE BANGALORE WARD NO-181 PID NO-55-846-193

a).Consist of 1Stilt + 1Ground + 2 only. 2. Sanction is accorded for Residential use only. The use of the building shall not be deviated to any

3) Area reserved for car parking shall not be converted for any other purpose.

4. Development charges towards increasing the capacity of water supply, sanitary and power main has to be paid to BWSSB and BESCOM if any.

5. Necessary ducts for running telephone cables, cubicles at ground level for postal services & space for dumping garbage within the premises shall be provided.

6. The applicant shall INSURE all workmen involved in the construction work against any accident / untoward incidents arising during the time of construction. 7. The applicant shall not stock any building materials / debris on footpath or on roads or on drains.

The debris shall be removed and transported to near by dumping yard. 8.The applicant shall maintain during construction such barricading as considered necessary to prevent dust, debris & other materials endangering the safety of people / structures etc. in

& around the site. 9. The applicant shall plant at least two trees in the premises.

10.Permission shall be obtained from forest department for cutting trees before the commencement

11.License and approved plans shall be posted in a conspicuous place of the licensed premises. The building license and the copies of sanctioned plans with specifications shall be mounted on a frame and displayed and they shall be made available during inspections. 12.If any owner / builder contravenes the provisions of Building Bye-laws and rules in force, the Architect / Engineer / Supervisor will be informed by the Authority in the first instance, warned in the second instance and cancel the registration if the same is repeated for the third time. 13. Technical personnel, applicant or owner as the case may be shall strictly adhere to the duties and responsibilities specified in Schedule - IV (Bye-law No. 3.6) under sub section IV-8 (e) to (k). 14. The building shall be constructed under the supervision of a registered structural engineer. 15.On completion of foundation or footings before erection of walls on the foundation and in the case of columnar structure before erecting the columns "COMMENCEMENT CERTIFICATE" shall be obtained. 16. Drinking water supplied by BWSSB should not be used for the construction activity of the building.

17. The applicant shall ensure that the Rain Water Harvesting Structures are provided & maintained in good repair for storage of water for non potable purposes or recharge of ground water at all times having a minimum total capacity mentioned in the Bye-law 32(a). 18.If any owner / builder contravenes the provisions of Building Bye-laws and rules in force, the authority will inform the same to the concerned registered Architect / Engineers / Supervisor in the

first instance, warn in the second instance and cancel the registration of the professional if the same is repeated for the third time. 19. The Builder / Contractor / Professional responsible for supervision of work shall not shall not materially and structurally deviate the construction from the sanctioned plan, without previous

approval of the authority. They shall explain to the owner s about the risk involved in contravention of the provisions of the Act, Rules, Bye-laws, Zoning Regulations, Standing Orders and Policy Orders of 20.In case of any false information, misrepresentation of facts, or pending court cases, the plan

sanction is deemed cancelled.

Special Condition as per Labour Department of Government of Karnataka vide ADDENDUM (HosadaagiHoodike) Letter No. LD/95/LET/2013, dated: 01-04-2013 :

KEY PLAN

72nd CROSS

ROAD

Applicant / Builder / Owner / Contractor and the construction workers working in the construction site with the "Karnataka Building and Other Construction workers Welfare Board"should be strictly adhered to

2. The Applicant / Builder / Owner / Contractor should submit the Registration of establishment and list of construction workers engaged at the time of issue of Commencement Certificate. A copy of the same shall also be submitted to the concerned local Engineer in order to inspect the establishment and ensure the registration of establishment and workers working at construction site or work place. 3. The Applicant / Builder / Owner / Contractor shall also inform the changes if any of the list of workers engaged by him.

4.At any point of time No Applicant / Builder / Owner / Contractor shall engage a construction worker in his site or work place who is not registered with the "Karnataka Building and Other Construction workers Welfare Board".

Note:

1.Accommodation shall be provided for setting up of schools for imparting education to the children o f construction workers in the labour camps / construction sites.

2.List of children of workers shall be furnished by the builder / contractor to the Labour Department which is mandatory.

3. Employment of child labour in the construction activities strictly prohibited. 4. Obtaining NOC from the Labour Department before commencing the construction work is a must. 5.BBMP will not be responsible for any dispute that may arise in respect of property in question. 6.In case if the documents submitted in respect of property in question is found to be false or

fabricated, the plan sanctioned stands cancelled automatically and legal action will be initiated.

7. THE OWNER / BUILDER SHOULD ENSURE THE REQUIRED SAFETY MEASURES WHILE EXCAVATION FOR BASEMENT/FOUNDATION AND CONSTRUCTING THE BASEMENT/ FOUNDATION/STILT AND UPPER FLOORS WITH REGARD TO THE STABILITY OF THE STRUCTURE, SAFETY OF THE NEIGHBOURS AND CONSTRUCTION LABOURERS. OWNER/BUILDER WILL BE HELD RESPONSIBLE FOR ANY LAPSES IN THIS REGARD.

The plans are approved in accordance with the acceptance for approval by the Assistant Director of town planning (south) on date: 19/08/2020 vide lp number: _BBMP /Ad.Com/ SUT/0261/20-21

This approval of Building plan/ Modified plan is valid for two years from the date of issue.

to terms and conditions laid down along with this building plan approval.

ASSISTANT DIRECTOR OF TOWN PLANNING (ZONE

BHRUHAT BENGALURU MAHANAGARA PALIKE

ALL DIMENSIONS ARE IN METER

AREA STATEMENT (BBMP)	VERSION NO.: 1.0.13			
/INCHONTENENT (BBMI)	VERSION DATE: 26/06/2020			
PROJECT DETAIL:	VERSION DATE: 20/00/2020			
Authority: BBMP	Plot Use: Residential			
Inward_No: BBMP/Ad.Com./SUT/0261/20-21	Plot SubUse: Bungalow			
Application Type: Suvarna Parvangi	Land Use Zone: Residential (Main)			
Proposal Type: Building Permission	Plot/Sub Plot No.: 193			
Nature of Sanction: NEW	PID No. (As per Khata Extract): 55-84	6-193		
Location: RING-II	Locality / Street of the property: 72ND 1ST STAGE, BANGALORE.	CROSS, KUMARSWAMY LAYOUT,		
Building Line Specified as per Z.R: NA				
Zone: South				
Ward: Ward-181				
Planning District: 211-Banashankari				
AREA DETAILS:	•	SQ.MT.		
AREA OF PLOT (Minimum)	(A)	41.36		
NET AREA OF PLOT	(A-Deductions)	41.36		
COVERAGE CHECK	•	•		
Permissible Coverage area (•	31.02		
Proposed Coverage Area (6°		25.46		
Achieved Net coverage area	,	25.46		
Balance coverage area left (13.44 %)	5.56		
FAR CHECK				
Permissible F.A.R. as per zo	` ,	72.38		
,	I and II (for amalgamated plot -)	0.00		
Allowable TDR Area (60% of		0.00		
Premium FAR for Plot within	. ,	0.00		
Total Perm. FAR area (1.75	72.38			
Residential FAR (100.00%)	40.55			
Proposed FAR Area	40.55			
Achieved Net FAR Area (0.9	40.55			
Balance FAR Area (0.77)				
BUILT UP AREA CHECK				
Proposed BuiltUp Area				
Achieved BuiltUp Area		91.54		

Approval Date: 08/19/2020 1:26:14 PM

Color Notes

COLOR INDEX

PLOT BOUNDARY ABUTTING ROAD PROPOSED WORK (COVERAGE AREA) EXISTING (To be retained) EXISTING (To be demolished)



OWNER / GPA HOLDER'S SIGNATURE

RUDRAPPA A.R NO-193, 72ND CROSS KUMARSWAMY LAYOUT 1ST STAGE RCC HOUSE BANGALORE WARD NO-181



ARCHITECT/ENGINEER /SUPERVISOR 'S SIGNATURE

MEHABOOB BHASHA REG NO-BCC/BL/3.6/E-3150/07-08 NO-03 6TH CROSS 5TH MAIN V R PURAM PLACE GUTTAHALLI BANGALORE-560003



PROJECT TITLE:

PROPOSED RESIDENTIAL BUILDING AT SITE NO-193,72ND CROSS KUMARSWAMY LAYOUT 1ST STAGE RCC HOUSE BANGALORE WARD NO-181 PID NO-55-846-193

DRAWING TITLE:

RESIDENTIAL BUILDING

SHEET NO: 1